

Potential for Severe Storms through Mid-Week

Highest Severe Risk Tuesday Evening and Night

Key Messages

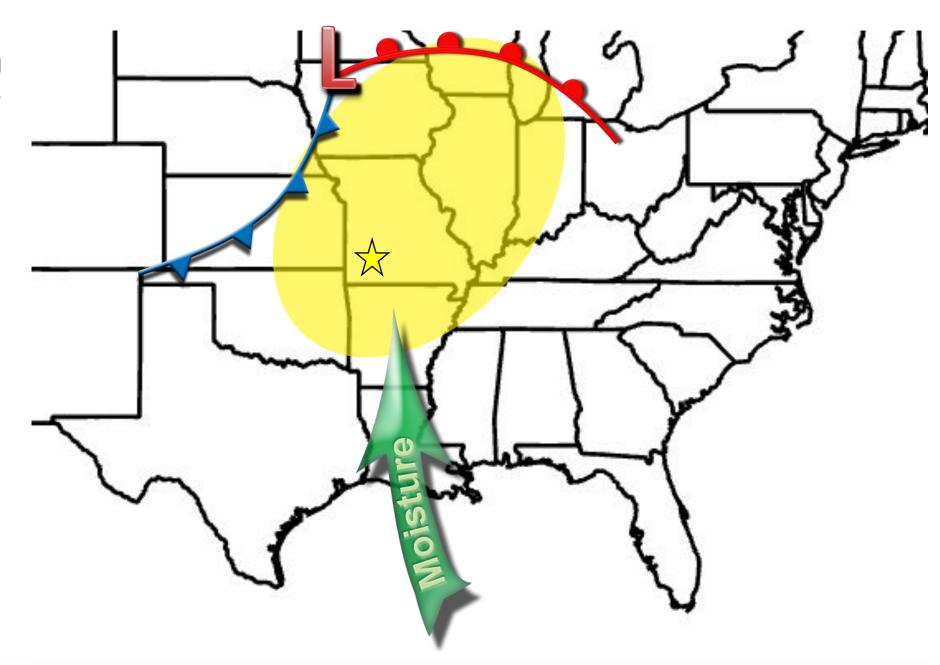
- → Marginal risk (1 of 5) for an isolated strong to severe thunderstorm this afternoon into the evening.
- → Slight (2 of 5) to Enhanced (3 of 5) risk for strong to severe thunderstorms Tuesday evening into Tuesday night.
- → Marginal (1 of 5) to Slight (2 of 5) risk for strong to severe thunderstorms
 Wednesday afternoon and evening.

Important Updates

→ Updated Severe Weather Outlooks through Wednesday.

Next Scheduled Briefing

→ Monday (May 20) around 4 pm



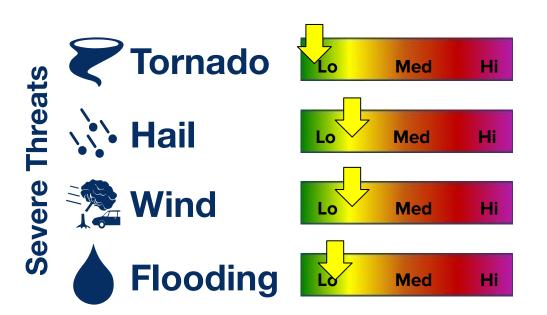


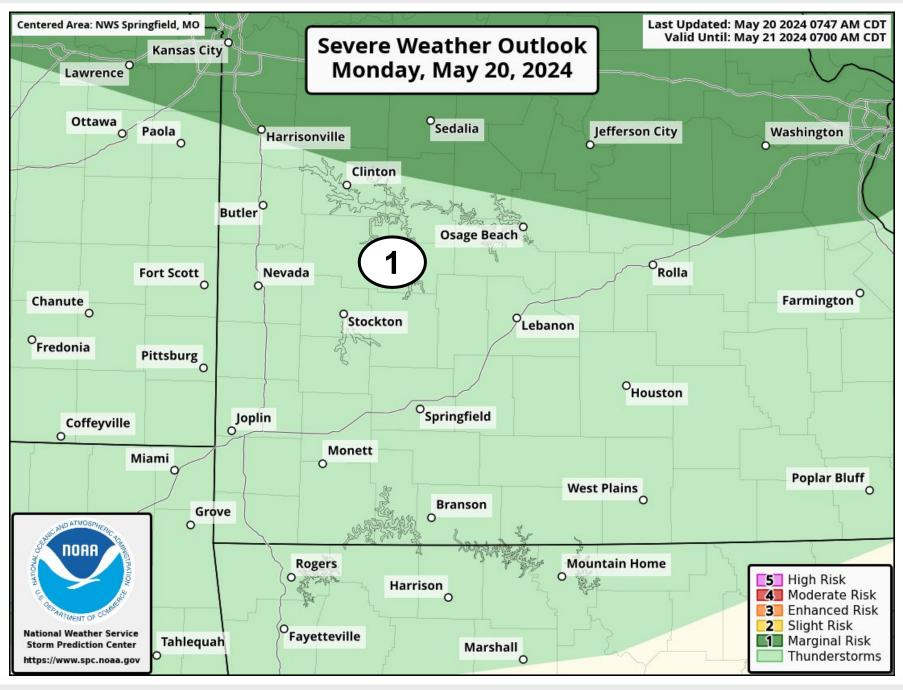
Today's Severe Weather Outlook

Late Afternoon into Early Evening (Between 3 to 7 pm)

Overview

- → A few isolated strong to severe thunderstorms for this afternoon into the early evening (between 3 to 7 pm).
- → Primary risks are hail up to the size of quarters and damaging wind gusts up to 60 mph.
- → Many areas may remain completely dry through this evening.







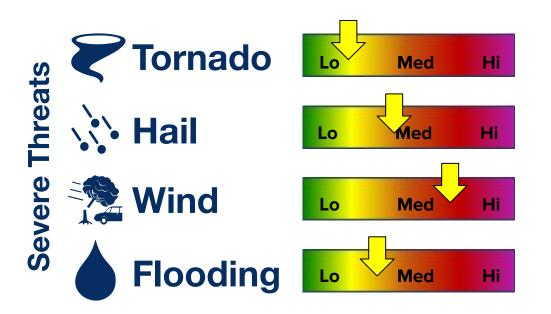


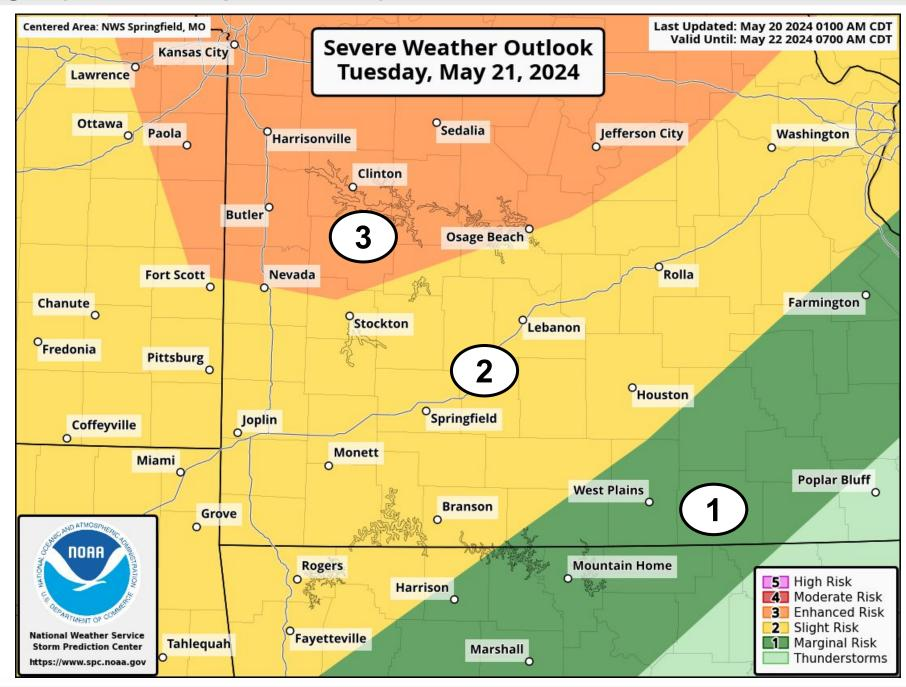
Tuesday Severe Weather Outlook

Tuesday Evening into Tuesday Night (Between 4 pm - 12 am)

Overview

- → A line of strong to severe thunderstorms moves through the area Tuesday evening into Tuesday night.
- → Highest chances for severe thunderstorms is along and north of a line from Nevada, MO to Osage Beach, MO.
- Primary hazard will be damaging wind gusts. Additional hazards include: severe hail, brief spin-up tornadoes, and localized flash flooding.





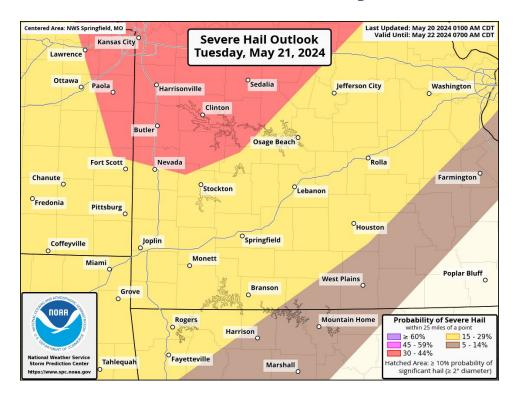




Tuesday Severe Weather Hazards

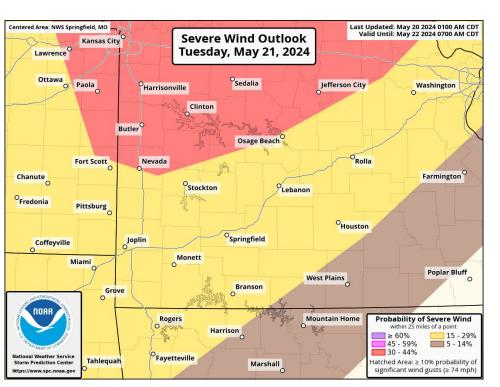
Wind is Primary Hazard

Hail Probability



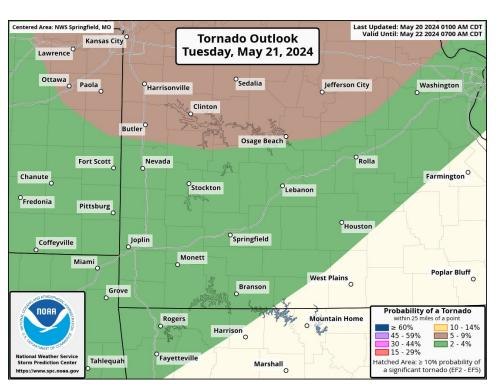
Quarters to Golf Balls

Wind Probability



60 to 70 mph

Tornado Probability



Brief spin-up tornado



Wednesday Severe Weather Outlook

Wednesday Afternoon into Wednesday Evening

What

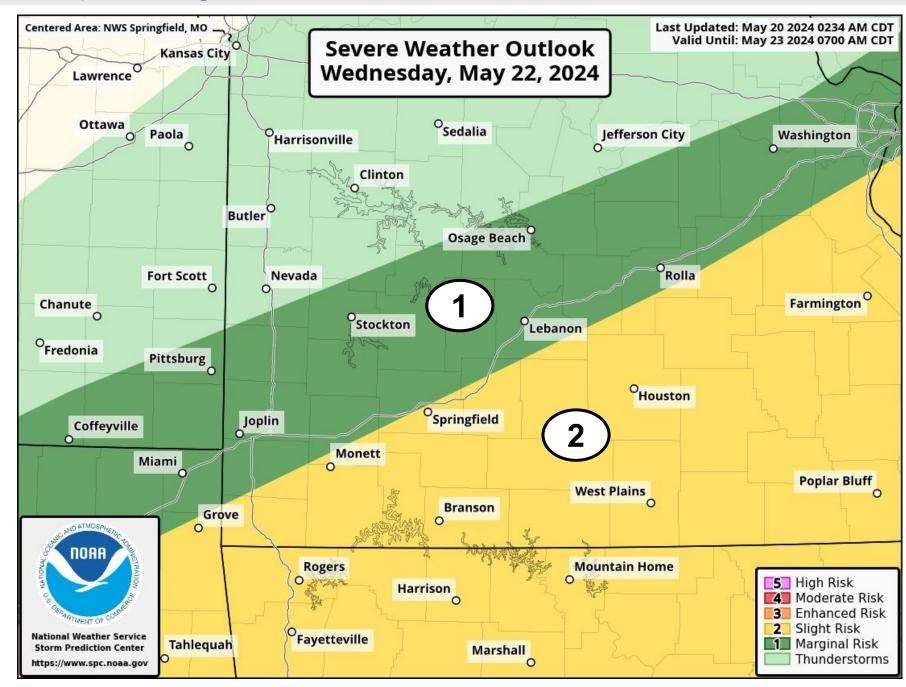
→ Potential for strong to severe thunderstorms capable of producing large hail and damaging wind gusts. Localized flash flooding will be an additional hazard.

Where

→ Greatest severe chances along and south of Interstate 44.

When

→ Wednesday Afternoon - Evening.





Excessive Rainfall Outlook Tuesday

Potential for Localized Flash Flooding

What

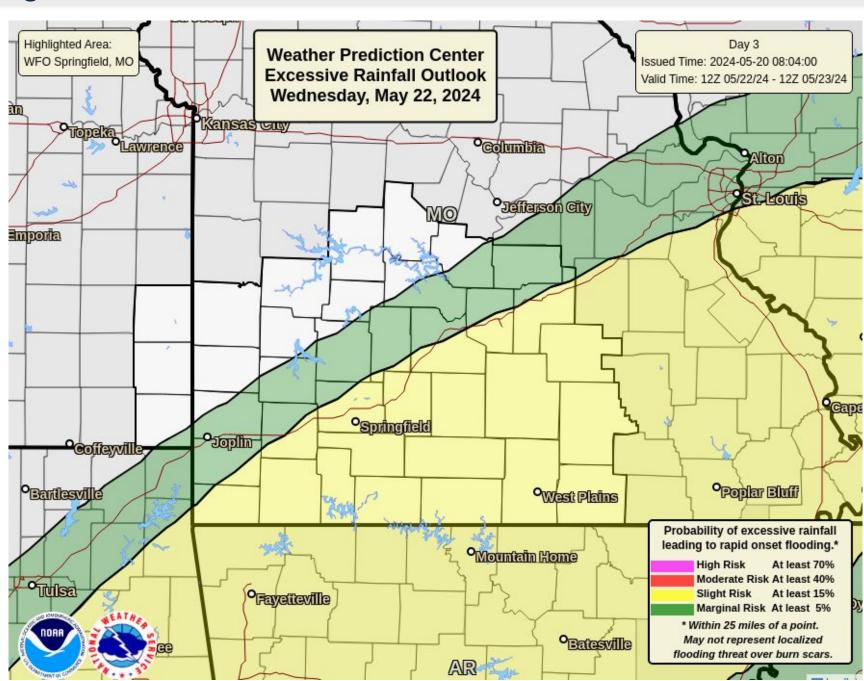
- → Potential for heavy rainfall and training thunderstorms with the system moving through Tuesday through Wednesday.
- → Flooding will become a threat in areas that receive multiple rounds of storms.

Where

→ Highest chances for heavy rainfall and localized flash flooding will be across portions of southern Missouri, generally south I-44.

When

- Multiple rounds of potentially training thunderstorms will impact the area Tuesday through Wednesday night.
- → Additional flooding concerns through the weekend as chances for thunderstorms exist each day after Wednesday.





Additional Resources

For Additional Information

- → NWS Springfield Webpage
- → IDSS Point Forecasts
- → Graphical Hazardous Weather Outlook
- → SPC Convective Outlooks
- → WPC Excessive Rainfall Outlooks
- → WPC Precipitation Outlooks
- → AHPS Lakes and Rivers
- → Submit Storm Reports



Follow @NWSSpringfield







