

Winter System Late Week

Main Impacts Thursday Evening through Friday

Key Messages

- Another winter system is expected Thursday evening through Friday.
- → The majority of snow will fall south of Missouri, but associated bands of snow are expected to bring light accumulations to the Ozarks.
- → All precipitation will be snow; there is no expectation for wintry mix.

Important Updates

→ Issuance of DSS packet

Columbia -90% Sedalia Harrisonville Jefferson -80% ercent Chance of 1" Snow or More (%) Clinion 48% -70% 58% Warsaw Osage -60% 74% Beach 54 49% Rolla -50% 69 Nevada 66% 49 Lebanon 55% 63 40% Pittsburg 66% 30% 60% 60 Springfield 75% Joplin 65 -20% Ava 80% 72% 77% West -10% Anderson Branson **Plains** Rogers Mountain Harrison

Probability of > 1 inch of Snow

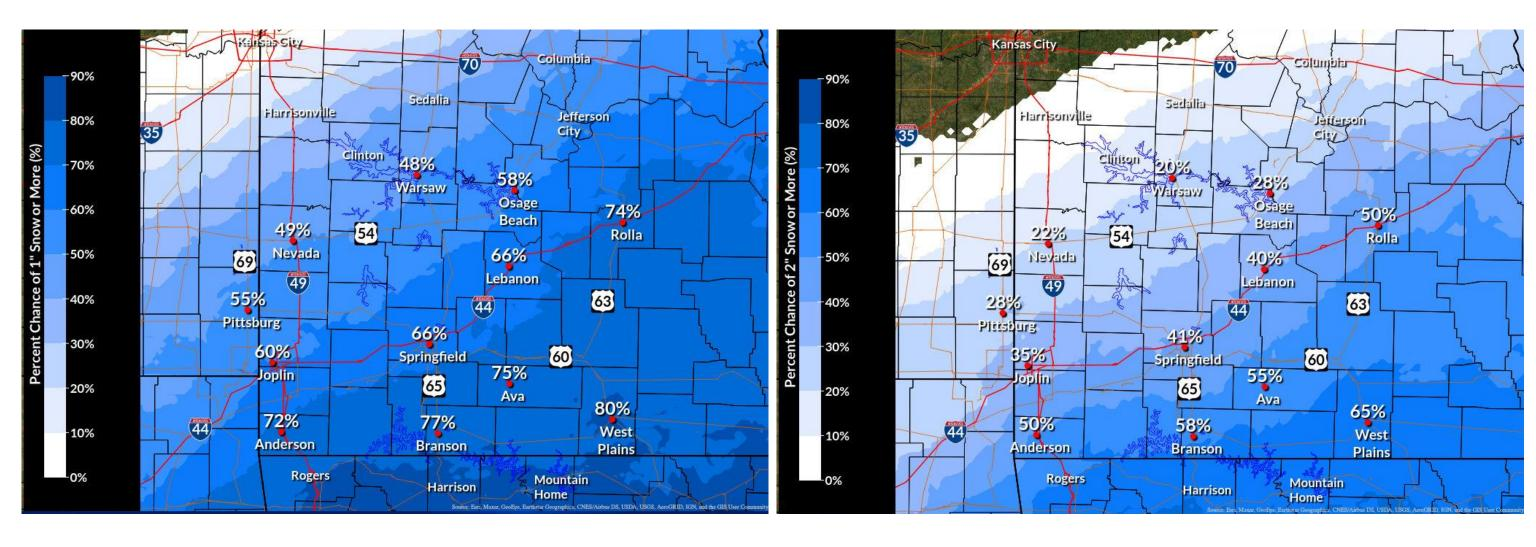
Next Scheduled Briefing

→ By 6 PM on January 8





Probabilistic Snow Accumulations



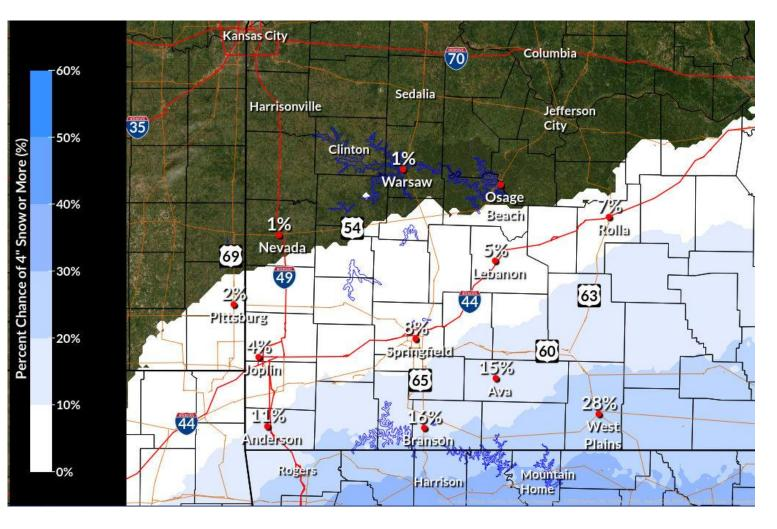
Probability of > 1 inch of Snow

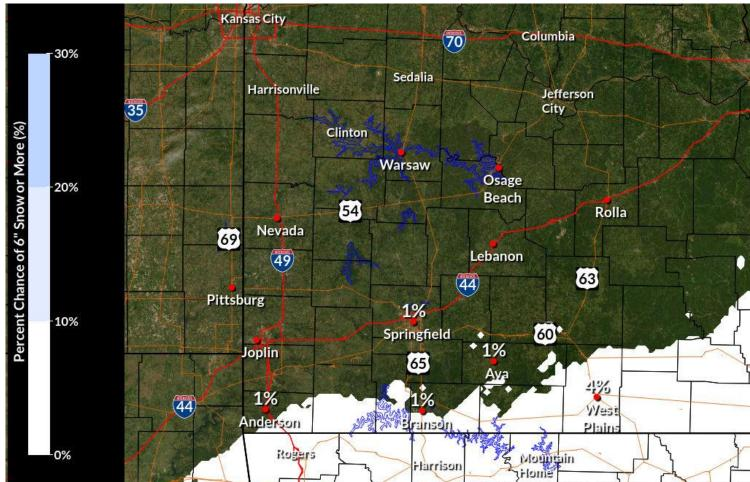
Probability of > 2 inches of Snow





Probabilistic Snow Accumulations





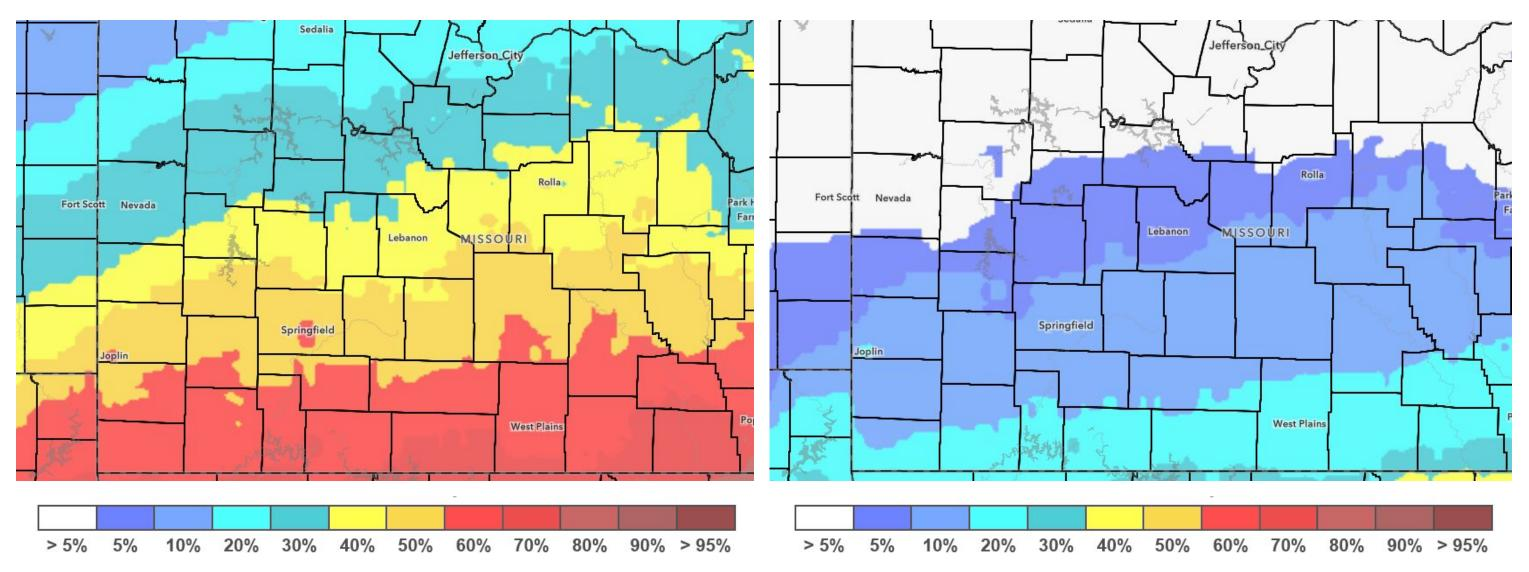
Probability of > 4 inches of Snow

Probability of > 6 inches of Snow





Friday



Probability of Minor Impacts

Probability of Moderate Impacts

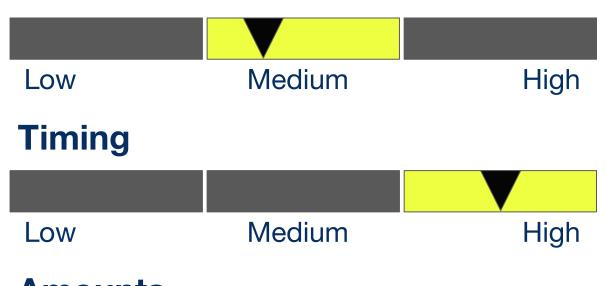
Probabilistic WSSI






Confidence Levels

Location



Amounts



Confidence Details

- The exact track of the parent system is not known for sure, though models are coming into better agreement on a more southerly track. A northerly shift is still possible, but looking less likely.
- → Snow bands are small features, and it is hard to know where exactly they will set up during the event.

Alternate Scenarios

- → The low pressure center takes a more northerly track, increasing snow amounts.
- → Small-scale bands of snow set up in unexpected locations, increasing amounts for some and decreasing amounts for others.



Winter Weather Resources

For Additional Information

- → NWS Springfield Webpage
- → IDSS Point Forecasts
- → Graphical Hazardous Weather Outlook
- → NWS Springfield Probabilistic Snowfall
- → MODOT Travel Map
- → KDOT Travel Map
- → Winter Weather Safety
- → Winter Weather Reference Sheet

Follow @NWSSpringfield







